### Welcome to the Floodplain Management Services Program (FPMS) /

### Planning Assistance to States and Tribes (PAS) Overview

#### U.S. Army Corps of Engineers Chicago District

- For audio:
  - Use the "call me" function OR
  - Call in: +1-844-800-2712; access code: 1994 69 9454
- Please introduce yourself, your organization, agency, or tribe in the chatbox
- Please remember to **keep yourself on mute** throughout the presentation
- If you have any questions/comments, write them in the chatbox
- The presentation will be recorded and distributed to attendees following the meeting.





Dave Handwerk, Planning Section Chief Kira Baltutis, Community Planner & District Tribal Liaison



### Agenda



- What is the Floodplain Management Services (FPMS) program?
- Types of services and common deliverables
- Examples of current and past studies
- FPMS Proposal Cycles and Deadlines
- Submitting applications
- Other USACE programs: Planning Assistance to States and Tribes (PAS)
- Other USACE programs: Continuing Authorities Program (CAP)
- Tribal Partnership Program (TPP)
- Q&A

# U.S.ARMY

#### What is the Floodplain Management Services (FPMS) Program?



- Provides information, technical support and guidance to communities on flood hazards to guide floodplain development.
- Proposals should seek to reduce flood risk through natural, nature-based or nonstructural means.
- Does not result in design or construction and should not duplicate efforts under other authorities.
- Disadvantaged Community focus is a priority.
- Typically take about 12 months but can extend up to 24.
- Budget typically \$50K \$100k; Generally no more than \$150k.
- Competitive program; not a grant program.
- Start in fiscal year 2025.



**Chicago District Boundaries** 





### **Types of Services**

- General Technical Services: Flood and floodplain data is obtained or developed and analyzed. Outreach to communities, localities, and other public entities may be provided.
- General Planning Guidance: Assistance and guidance is provided on floodplain management planning.
- Guides, Pamphlets, and Supporting Studies.
   Flood and floodplain data/information are obtained and disseminated to states, local governments, federal agencies, and private citizens.

#### **Common Products**

- Flood Modeling and Preparedness
- Flood Hazard Vulnerability Analysis
- Flood Proofing
- Inundation of Flood Plain Mapping
- Hurricane Preparedness and Evacuation
- Evacuation of Structural and Nonstructural Alternatives
- Storm Water Management
- Emergency Action Plain/Floodplain Management Plan
- Dam Failure Analysis
- Inventory of Flood Prone Structure
- Nonstructural Flood Risk Management Workshops
- Risk Communication and Public Education
- Natural and Nature-Based Solutions
- Assessment Tools and Processes



#### **Examples of Past and Current FPMS Studies**

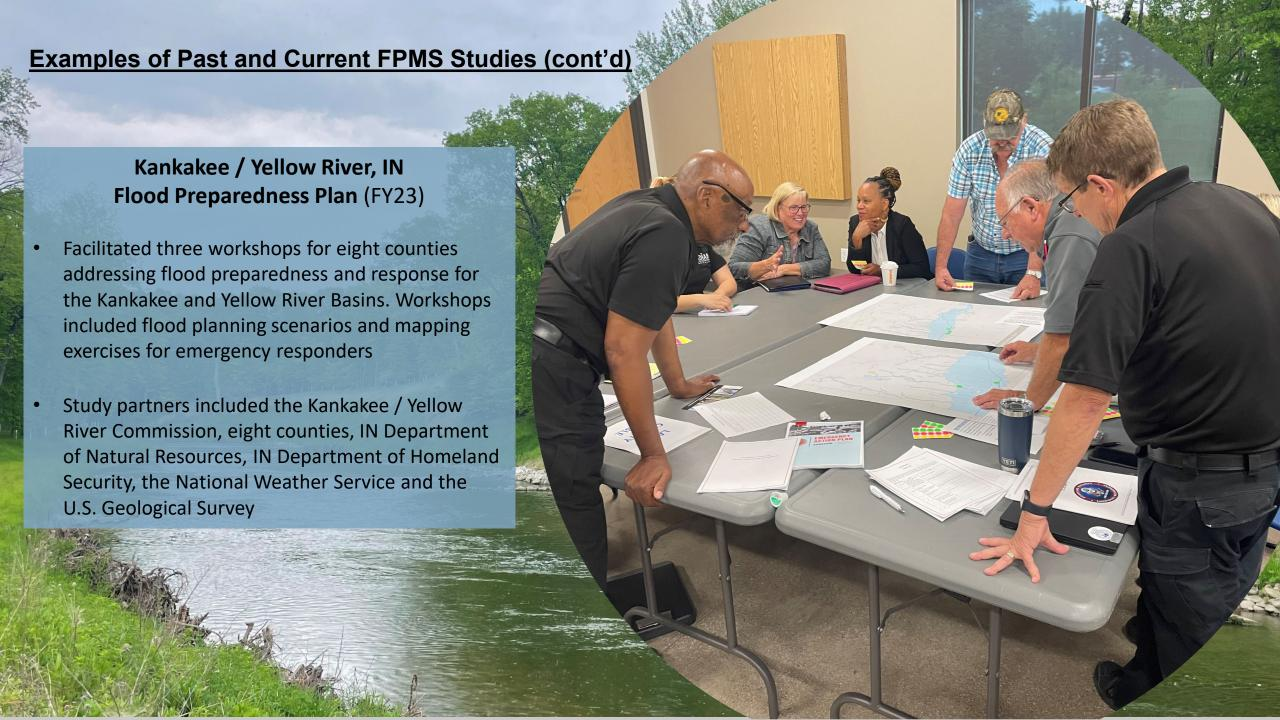
#### Posen, IL Floodplain Analysis (ongoing)

- Assessing flood-prone areas with the goal of alleviating an overloaded combined sewer system and removing the Village from FEMA's Zone A
- Study is performed in partnership with the Metropolitan Water Reclamation District of Greater Chicago (MWRDGC)

#### East River Watershed, WI (FY23)

- Three studies in the East River watershed that addressed stakeholder coordination and community outreach, a flood warning system through a future gage installation, and a flood storage analysis
- Study partners included the East River Collaborative, Brown County Emergency Management, the City of Green Bay and the National Weather Service







### **Submitting Request Letters and Relevant Materials**



- How to Apply:
  - ✓ Submit request letter to <u>Kira.M.Baltutis@usace.army.mil</u> and <u>David.R.Handwerk@usace.army.mil</u> (we can assist in preparation)
  - ✓ Include information on the nature and location of flooding.
- Deadline: June 7, 2024 (earlier coordination appreciated)
- **Contact for Questions**: Kira Baltutis at <u>Kira.M.Baltutis@usace.army.mil</u> or Dave Handwerk at <u>David.R.Handwerk@usace.army.mil</u>



#### Planning Assistance to States and Tribes (PAS)



- Planning assistance to states, Native American Indian tribes, and local governments to manage their water and related land resources.
- Non-Federal governments or non-profit organizations.
- Does not provide Federal funding for project design and implementation.
- 50-50 Cost sharing\*.
- Non-Federal share can include work in kind.
- Broader range of services than FPMS.
- Can be larger budget than FPMS.



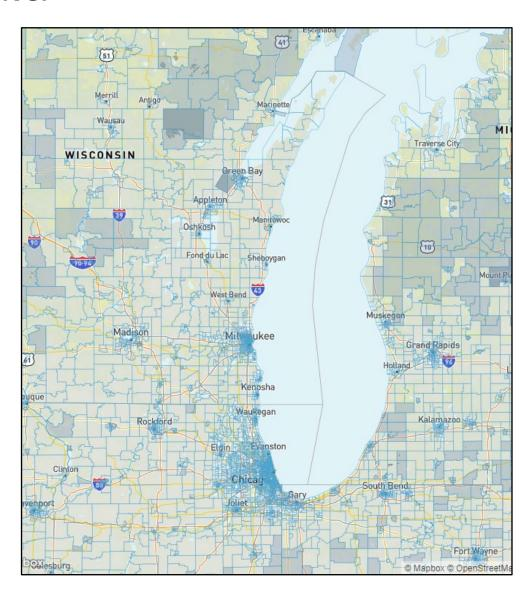
**Chicago District Boundaries** 



### Planning Assistance to States and Tribes (PAS) **Cost Share Waiver**



- Section 8119 of the Water Resources Development Act of 2022 provides for 100% Federal funding for PAS studies in economically disadvantaged communities.
- **Economically Disadvantaged Communities:** 
  - Federally Recognized Tribe,
  - Climate and Economic Justice Screening Tool (CEJST) (https://screeningtool.geoplatform.gov),
  - Low per capita income of 80 percent of the national average and/or,
  - Unemployment rate at least 1 percent greater than the National Average.
- We can assist in determining eligibility.





### **Examples of Past and Current PAS Studies**

#### **Chicago Waterways Restoration Framework Plan**

- County wide investigation of potential for improved recreational and ecological function of Chicago Waterway system.
- Multi-Agency Study City of Chicago, Chicago Park
   District, MWRDGC, Cook County Forest Preserve District.
- Will be used in an upcoming Authorized Corps Feasibility Study.





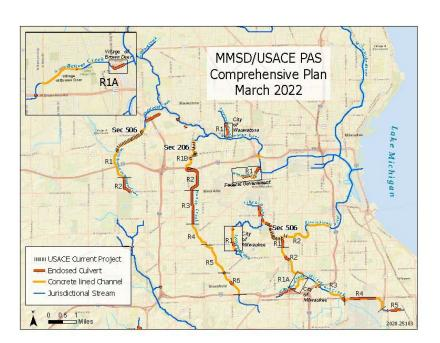
### **Examples of Past and Current PAS Studies (cont'd)**

#### Milwaukee, Wisconsin Channel Assessment

- Assessment of 7.6 miles of concrete lined channels and 6.4 miles of enclosed culverts.
- Focus on developing a comprehensive plan for channel naturalization to improve ecological function while maintaining drainage capacity.
- Project Partner Metropolitan Milwaukee Sewerage District.









#### **Continuing Authorities Program (CAP)**



- Standing Congressional Authorizations for smaller Corps projects.
- Includes Feasibility, Design, and Implementation.
- Feasibility Phase 50% Federal / 50% non-Federal cost share (first \$100k full Federal).
- Implementation typically 65% / 35% cost share.
- Federal cost limits.
- Competitive Program.
- Some Current Examples:
  - Underwood Creek, WI (Section 206)
  - Red Mill Pond Dam Removal, Portage, IN (Section 206)
  - Joliet, IL Levee Rehabilitation (Section 205)

#### CAP Authorities and their Project Purposes

**Section 14**: Streambank and shoreline erosion protection of public works and non-profit public services

**Section 103**: Beach erosion and hurricane and storm damage reduction

**Section 107**: Navigation improvements

**Section 111**: Shore damage prevention or mitigation caused by Federal navigation projects

Section 204: Beneficial uses of dredged material

**Section 205**: Flood control

**Section 206**: Aquatic ecosystem restoration

**Section 208**: Removal of obstructions, clearing channels for flood control

**Section 1135**: Project modifications for improvement of the environment



#### **Tribal Partnership Program (TPP)**



The Tribal Partnership Program (TPP) provides authority for the Army Corps to perform water-related planning activities and activities related to the study, design and construction of water resources development projects locate primarily on Tribal lands that substantially benefit federally-recognized Tribes.

**Federal Funding:** The Army Corps is responsible for all feasibility study costs up to \$648,000. Separately, the USACE is responsible for all construction costs up to \$648,000. All costs over \$648,000 for either the study or construction are shared with the Tribe.

**Tribal Responsibilities:** All feasibility study and construction costs above \$648,000 are shared by the federal government and the Tribe. All of the sponsor's share may be provided as in-kind services as negotiated in a Cost Sharing Agreement.

#### **Types of Projects Possible:**

- Flood damage reduction
- Ecosystem restoration
- Cultural and natural resources preservation
- Erosion and sedimentation control
- Water control management changes
- Watershed and river basin studies

To learn more, please contact the Chicago District's Tribal Liaison – Kira Baltutis at Kira.m.Baltutis@usace.army.mil





## **Questions?**



### **Contacts:**

Dave Handwerk, <u>David.R.Handwerk@usace.army.mil</u> 312.846.5455 Kira Baltutis, <u>Kira.M.Baltutis@usace.army.mil</u> 312.846.5514